

TASMANIAN GOVERNMENT GAZETTE

PUBLISHED BY AUTHORITY ISSN 0039-9795

WEDNESDAY 12 AUGUST 2020

No. 22 014

CONTENTS

Notice	Page
Notices to Creditors	635
Administration and Probate	636
Water Management	636
Land Acquisition	637
Living Marine Resources	649
Poisons	651
Emergency Managament	651
Staff Movements	652

Tasmanian Government Gazette

Text copy to be sent to Acrodata Tasmania Pty Ltd. Email: govt.gazette@acrodata.com.au Fax: (03) 8888 9948 Mail: GPO Box 1487, Hobart Tas. 7001

Order Information

When using this facility please ensure that your order and a copy of the material are faxed to Acrodata Tasmania Pty Ltd on (03) 8888 9948

Deadlines

All copy must be received by last mail Friday or 4pm Friday prior to publication. A proof will be emailed prior to publication. Please supply an email address in order for us to forward a proof. If your advertisement requires alterations, they are to be sent as soon as possible, but before 4pm on the Monday prior to publication. After this deadline Acrodata Tasmania Pty Ltd will not be held responsible for any errors and the advertisement will be printed.

Enquiries

Subscriptions enquiries phone 0407 998 184 Account enquiries phone (03) 6210 9666 Gazette Notice enquiries phone (03) 6210 9631

Out of Hours Special Gazette Notifications

Out-of-hours notification for Special Gazette phone (03) 6210 9634 or mobile 0448 046 747

Gazette and State Service Online

The Tasmanian Government Gazette and State Service Notices are now available online at:—www.gazette.tas.gov.au

Notices to Creditors

GLENDA EVELYN COWEN late of 98 Rockingham Drive, Clarendon Vale in Tasmania, Cleaner, Widowed, Deceased.

Creditors, next of kin and others having claims in respect of the property or estate of the deceased, GLENDA EVELYN COWEN who died on 4th day of May 2020, are required by the Executor, TPT WEALTH LTD of Level 2 137 Harrington Street, Hobart in Tasmania, to send particulars to the said Company by the 12th day of September 2020, after which date the Executor may distribute the assets, having regard only to the claims of which it then has notice.

Dated this twelfth day of August 2020.

SANDRA KIRK, Trust Administrator.

GERRIT CORNELIS VLAGSMA late of 28 Sophia Street, Tullah in Tasmania, Retired Truck Driver, Divorced, Deceased.

Creditors, next of kin and others having claims in respect of the property or estate of the deceased, GERRIT CORNELIS VLAGSMA who died on 7th day of June 2020, are required by the Executor, TPT WEALTH LTD of Level 2 137 Harrington Street, Hobart in Tasmania, to send particulars to the said Company by the 12th day of September 2020, after which date the Executor may distribute the assets, having regard only to the claims of which it then has notice.

Dated this twelfth day of August 2020.

KAY PHILPOTT, Trust Administrator.

STEPHEN SINCLAIR ROE late of 28 Frederick Street, Brighton in Tasmania who died on the 26th October 2019

Creditors, next of kin and others having claims in respect of the property of the abovenamed deceased are required by the Executors, JENNIFER LOUISE AMOS and TERRY HENRY AMOS, c/- Murdoch Clarke of 10 Victoria Street, Hobart in Tasmania to send particulars to the said Executors and to the Registrar of the Supreme Court of Tasmania on or before the 12th day of September, 2020 after which date the Executors may distribute the assets, having regard only to the claims of which the Executors then have notice.

Dated this twelfth day of August 2020.

MURDOCH CLARKE, Solicitors to the Estate.

HELEN ASTAIRE LIND late of 69 Hobart Road, New Norfolk in Tasmania who died on the 13th April 2020.

Creditors, next of kin and others having claims in respect of the property of the abovenamed deceased are required by the Executors, JUDITH HELEN LIND, JANE FRANCES GREIG, ANN MEREDITH POTTER and DAVID MILNE WHITEHOUSE, c/- Murdoch Clarke of 10 Victoria Street, Hobart in Tasmania to send particulars to the said Executors and to the Registrar of the Supreme Court of Tasmania on or before the 12th day of September, 2020 after which date the Executors may distribute the assets, having regard only to the claims of which the Executors then have notice.

Dated this twelfth day of August 2020.

MURDOCH CLARKE, Solicitors to the Estate.

KATHLEEN PATRICIA ALLEN, late of Fairway Rise Lifestyle Village, 2 Toogood Avenue, Lindisfarne in Tasmania, Clerical Officer / Widowed, died on 20 June 2020.

Creditors, next of kin and others having claims in respect of the property of the abovenamed deceased, are required by the Executor, BRIDGET FIONA EMILY RHEINBERGER, C/- Tremayne Fay Rheinberger Lawyers, 119 Macquarie Street, Hobart in Tasmania to send particulars of their claim in writing to the Registrar of the Supreme Court of Tasmania by 14 September 2020, after which date the Executor may distribute the assets, having regard only to the claims of which she then has notice.

Dated this twelfth day of August 2020.

TREMAYNE FAY RHEINBERGER LAWYERS Solicitors for the Estate.

NOTICE is hereby given that the Public Trustee has filed in the office of the Registrar of the Supreme Court at Hobart an election to administer the estate(s) of

CHARLES LINLEY STANTON late of 2/4A Fingerpost Road South Hobart in Tasmania Record Shop Owner/Single Man deceased

ARTHUR EDWARD GRIFFIN late of Uniting AgeWell 12-22 Hobart Road Kings Meadows in Tasmania Trade Assistant/ Widower deceased

Dated this twelfth day of August 2020.

DAVID BENBOW, Chief Executive Officer, Public Trustee Email: tpt@publictrustee.tas.gov.au

IMELDA FRANCESCA EUGSTER late of 1/3 Giblin Street, Lenah Valley in Tasmania, deceased.

Creditors, Next of Kin and others having claims in respect of the property or estate of the abovenamed deceased who died on the 2nd day of June 2019 are required by the Executors, DAVID MARTIN REES and SCOTT WILLIAM LAW, to send particulars of their claim to the Registrar of the Supreme Court of Tasmania, GPO Box 167, Hobart 7001 by the 14th day of September 2020 after which date the Executors may distribute the assets having regard only to the claims of which they have notice.

Dated this twelfth day of August 2020.

E.R. HENRY WHERRETT & BENJAMIN

Administration and Probate

Administration and Probate Act 1935

Notice for Claims

JOHN MORRIS MCLEAN late of Freemasons Home 7 Ballawinnie Road Lindisfarne in Tasmania.

Creditors, next of kin and others having claims in respect of the property or estate of the deceased JOHN MORRIS MCLEAN who died on the 18 February 2020 are required by the Executors IAN JOHN MCLEAN, MARK JAMES MCLEAN and SUSAN BEVERLEY KEELE C/- Simmons Wolfhagen of Level 4, 99 Bathurst Street, Hobart in Tasmania to send particulars to Simmons Wolfhagen and to the Registrar of the Supreme Court of Tasmania, GPO Box 167, Hobart in Tasmania 7001 by the 11 September 2020 after which date the Executors may distribute the assets, having regard only to the claims of which they then have notice.

Dated this twelfth day of August 2020.

SIMMONS WOLFHAGEN, Solicitors for the Executors.

Administration and Probate Act 1935

Notice for Claims

In the Estate of FAITH PETERS late of Regis Aged Care, Norwood in Tasmania who died on 18 January 2020 at Regis Aged Care, Norwood in Tasmania.

NOTICE is hereby given that all creditors, next of kin and other persons having claims in respect of the property or the Estate of the abovenamed deceased, are required by the Executors MICHAEL WILLIAM PETERS of 33 Stephensdale Drive, Riverside in Tasmania, and JENNIFER JOY ELMER of 23 Bluegum Road, Youngtown in Tasmania to send particulars in writing to The Registrar, Probate Registry, Supreme Court of Tasmania, Salamanca Place, Hobart in Tasmania on or before 11 September 2020 after which date the Executors may distribute the assets having regard only to the claims of which they then have notice.

Dated this twelfth day of August 2020.

ARCHER BUSHBY, Solicitors for the Estate.

Water Management

Water Management Act 1999

ELIZABETH MACQUARIE IRRIGATION TRUST

2020 Election of 3 Trustees

CERTIFICATE OF ELECTION

In accordance with the *Water Management Act 1999* and the *Water Management (Electoral and Polling) Regulations 2019* I have declared the following candidates elected. Trustees are elected for a period of three (3) years

LAKE LEAKE/ELIZABETH/MACQUARIE IRRIGATION DISTRICT

David J DOWNIE

TOOMS LAKE/MACQUARIE IRRIGATION DISTRICT

John CAMERON (elected unopposed)

Hamish Thomas WALLACE (elected unopposed)

Dated this sixth day of August 2020.

KRISTI READ, Returning Officer Tasmanian Electoral Commission

Land Acquisition

LAND ACQUISITION ACT 1993 NOTICE OF ACQUISITION

(Section 18)

In pursuance of Section 18 of the Land Acquisition Act 1993, I, Timothy William Grant, Valuer-General acting as delegate of the Minister of the Crown for the time being administering the Land Acquisition Act 1993 do hereby declare that the easement in the Schedule(s) hereto is taken and vested in the Crown absolutely under the said Act for the authorised purpose of an Easement of Support.

Given under my hand this 5th day of August 2020.

Tim Grant Valuer-General Department of Primary Industries, Parks, Water and Environment 134 Macquarie Street, Hobart

SCHEDULE ONE

An Easement of Support and restrictions as to the use of the land marked 'Easement of Support' on the Plan of Survey P75668 in the land situated in the Parish of Sorell, Land District of Pembroke in the Office of the Recorder of Titles being the Easement Land consisting of 46.4m2 comprised in Folio of the Register Volume 75668 Folio 49 of which Lynnsey Mary Rudd and David Robert McCarthy are the registered proprietors.

SCHEDULE TWO

The Easement of Support is defined as follows: -

Firstly, all the full and free right and liberty for the Crown, its employees, agents and contractors at all times:

- to have access to and enter upon the Easement Land making good all damage occasioned thereby, for the purpose of installing Rock Bolts;
- b. to install, inspect, alter, repair, renew, and maintain the Rock Bolts on the Easement Land;
- c. to cut away, remove and keep clear all trees which may at any time encroach or be in or on the Easement Land and which may endanger or interfere with the proper installation and operation of the Rock Bolts and make good any damage occasioned thereby;
- d. to remove and keep clear all fencing and other obstructions or erections of any nature whatsoever which may at any time encroach or be in or on the Easement Land and which may endanger or interfere with the proper operation of the Rock Bolts and make good any damage occasioned thereby:
- e. to have the right to have the Rock Bolts remain on the Easement Land at all times.

Secondly the benefit of a covenant for the Crown not to excavate or penetrate the ground howsoever to a depth exceeding 1.2 metres to the intent that the burden of the covenant may run with and bind the Easement Land and every part thereof and that the benefit may be annexed to the easement first hereinbefore described.

Rock bolt means a steel rod drilled at or near a horizontal angle to the ground below the natural surface behind a retaining wall to provide structural support for the retaining wall.

Location: South East Traffic Solution-Midway Point Intersection Solution

Municipal Area: Sorell

LAND ACQUISITION ACT 1993 NOTICE OF ACQUISITION

(Section 18)

In pursuance of Section 18 of the Land Acquisition Act 1993, I, Timothy William Grant, Valuer-General acting as delegate of the Minister of the Crown for the time being administering the Land Acquisition Act 1993 do hereby declare that the easement in the Schedule(s) hereto is taken and vested in the Crown absolutely under the said Act for the authorised purpose of an Easement of Support.

Given under my hand this 5th day of August 2020.

Tim Grant Valuer-General Department of Primary Industries, Parks, Water and Environment 134 Macquarie Street, Hobart

SCHEDULE ONE

An Easement of Support and restrictions as to the use of the land marked 'Easement of Support' on the Plan of Survey P75767 in the land situated in the Parish of Sorell Land District of Pembroke in the Office of the Recorder of Titles being the Easement Land consisting of 86.0m2 comprised in Folio of the Register Volume 75767 Folio 66 of which Martin Kent Taylor and Angela Louise Taylor are the registered proprietors.

SCHEDULE TWO

The Easement of Support is defined as follows: -

Firstly, all the full and free right and liberty for the Crown, its employees, agents and contractors at all times:

- a. to have access to and enter upon the Easement Land making good all damage occasioned thereby, for the purpose of installing Rock Bolts;
- b. to install, inspect, alter, repair, renew, and maintain the Rock Bolts on the Easement Land;
- c. to cut away, remove and keep clear all trees which may at any time encroach or be in or on the Easement Land and which may endanger or interfere with the proper installation and operation of the Rock Bolts and make good any damage occasioned thereby;
- d. to remove and keep clear all fencing and other obstructions or erections of any nature whatsoever which may at any time encroach or be in or on the Easement Land and which may endanger or interfere with the proper operation of the Rock Bolts and make good any damage occasioned thereby;
- e. to have the right to have the Rock Bolts remain on the Easement Land at all times.

Secondly the benefit of a covenant for the Crown not to excavate or penetrate the ground howsoever to a depth exceeding 1.2 metres to the intent that the burden of the covenant may run with and bind the Easement Land and every part thereof and that the benefit may be annexed to the easement first hereinbefore described.

Rock bolt means a steel rod drilled at or near a horizontal angle to the ground below the natural surface behind a retaining wall to provide structural support for the retaining wall.

Location: South East Traffic Solution-Midway Point Intersection Solution

Municipal Area: Sorell

(26-17-84)

(Section 18)

In pursuance of Section 18 of the *Land Acquisition Act 1993*, I, Timothy William Grant, Valuer-General acting as delegate of the Minister of the Crown for the time being administering the *Land Acquisition Act 1993* do hereby declare that the easement in the Schedule(s) hereto is taken and vested in the Crown absolutely under the said Act for the authorised purpose of an Easement of Support.

Given under my hand this 5th day of August 2020.

Tim Grant Valuer-General Department of Primary Industries, Parks, Water and Environment 134 Macquarie Street, Hobart

SCHEDULE ONE

An Easement of Support and restrictions as to the use of the land marked 'Easement of Support' on the Plan of Survey SP48906 in the land situated in the Town of Sorell in the Office of the Recorder of Titles being the Easement Land consisting of 98.0m2 comprised in Folio of the Register Volume 48906 Folio 1 of which Rodney Hurst Archer and Janice Mary Archer are the registered proprietors.

SCHEDULE TWO

The Easement of Support is defined as follows: -

Firstly, all the full and free right and liberty for the Crown, its employees, agents and contractors at all times:

- to have access to and enter upon the Easement Land making good all damage occasioned thereby, for the purpose of installing Rock Bolts;
- b. to install, inspect, alter, repair, renew, and maintain the Rock Bolts on the Easement Land;
- to cut away, remove and keep clear all trees which may at any time encroach or be in or on the Easement Land and which may endanger or interfere with the proper installation and operation of the Rock Bolts and make good any damage occasioned thereby;
- d. to remove and keep clear all fencing and other obstructions or erections of any nature whatsoever which may at any time encroach or be in or on the Easement Land and which may endanger or interfere with the proper operation of the Rock Bolts and make good any damage occasioned thereby;
- e. to have the right to have the Rock Bolts remain on the Easement Land at all times.

Secondly the benefit of a covenant for the Crown not to excavate or penetrate the ground howsoever to a depth exceeding 1.2 metres to the intent that the burden of the covenant may run with and bind the Easement Land and every part thereof and that the benefit may be annexed to the easement first hereinbefore described.

Rock bolt means a steel rod drilled at or near a horizontal angle to the ground below the natural surface behind a retaining wall to provide structural support for the retaining wall.

Location: South East Traffic Solution-Midway Point Intersection Solution

Municipal Area: Sorell

LAND ACQUISITION ACT 1993 NOTICE OF ACQUISITION (Section 18)

In pursuance of Section 18 of the *Land Acquisition Act 1993*, I, Timothy William Grant, Valuer-General acting as delegate of the Minister of the Crown for the time being administering the *Land Acquisition Act 1993* do hereby declare that the easement in the Schedule(s) hereto is taken and vested in the Crown absolutely under the said Act for the authorised purpose of an Easement of Support.

Given under my hand this 5th day of August 2020.

Tim Grant Valuer-General Department of Primary Industries, Parks, Water and Environment 134 Macquarie Street, Hobart

SCHEDULE ONE

An Easement of Support and restrictions as to the use of the land marked 'Easement of Support' on the Plan of Survey 166260 in the land situated in the Town of Sorell in the Office of the Recorder of Titles being the Easement Land consisting of 63.9m2 comprised in Folio of the Register Volume 166260 Folio 2 of which Rohan Limaye is the registered proprietor.

SCHEDULE TWO

The Easement of Support is defined as follows: -

Firstly, all the full and free right and liberty for the Crown, its employees, agents and contractors at all times:

- to have access to and enter upon the Easement Land making good all damage occasioned thereby, for the purpose of installing Rock Bolts;
- b. to install, inspect, alter, repair, renew, and maintain the Rock Bolts on the Easement Land;
- c. to cut away, remove and keep clear all trees which may at any time encroach or be in or on the Easement Land and which may endanger or interfere with the proper installation and operation of the Rock Bolts and make good any damage occasioned thereby;
- d. to remove and keep clear all fencing and other obstructions or erections of any nature whatsoever which may at any time encroach or be in or on the Easement Land and which may endanger or interfere with the proper operation of the Rock Bolts and make good any damage occasioned thereby;
- e. to have the right to have the Rock Bolts remain on the Easement Land at all times.

Secondly the benefit of a covenant for the Crown not to excavate or penetrate the ground howsoever to a depth exceeding 1.2 metres to the intent that the burden of the covenant may run with and bind the Easement Land and every part thereof and that the benefit may be annexed to the easement first hereinbefore described.

Rock bolt means a steel rod drilled at or near a horizontal angle to the ground below the natural surface behind a retaining wall to provide structural support for the retaining wall.

Location: South East Traffic Solution-Midway Point Intersection Solution

Municipal Area: Sorell

(26-17-85)

(Section 18)

In pursuance of Section 18 of the *Land Acquisition Act 1993*, I, Timothy William Grant, Valuer-General acting as delegate of the Minister of the Crown for the time being administering the *Land Acquisition Act 1993* do hereby declare that the easement in the Schedule(s) hereto is taken and vested in the Crown absolutely under the said Act for the authorised purpose of an Easement of Support.

Given under my hand this 5th day of August 2020.

Tim Grant Valuer-General Department of Primary Industries, Parks, Water and Environment 134 Macquarie Street, Hobart

SCHEDULE ONE

An Easement of Support and restrictions as to the use of the land marked 'Easement of Support' on the Plan of Survey 166260 in the land situated in the Town of Sorell in the Office of the Recorder of Titles being the Easement Land consisting of 128.3m2 comprised in Folio of the Register Volume 166260 Folio 1 of which Shirley Ann Joiner is the registered proprietor.

SCHEDULE TWO

The Easement of Support is defined as follows: -

Firstly, all the full and free right and liberty for the Crown, its employees, agents and contractors at all times:

- to have access to and enter upon the Easement Land making good all damage occasioned thereby, for the purpose of installing Rock Bolts;
- b. to install, inspect, alter, repair, renew, and maintain the Rock Bolts on the Easement Land;
- to cut away, remove and keep clear all trees which may at any time encroach or be in or on the Easement Land and which may endanger or interfere with the proper installation and operation of the Rock Bolts and make good any damage occasioned thereby;
- d. to remove and keep clear all fencing and other obstructions or erections of any nature whatsoever which may at any time encroach or be in or on the Easement Land and which may endanger or interfere with the proper operation of the Rock Bolts and make good any damage occasioned thereby;
- e. to have the right to have the Rock Bolts remain on the Easement Land at all times.

Secondly the benefit of a covenant for the Crown not to excavate or penetrate the ground howsoever to a depth exceeding 1.2 metres to the intent that the burden of the covenant may run with and bind the Easement Land and every part thereof and that the benefit may be annexed to the easement first hereinbefore described.

Rock bolt means a steel rod drilled at or near a horizontal angle to the ground below the natural surface behind a retaining wall to provide structural support for the retaining wall.

Location: South East Traffic Solution-Midway Point Intersection Solution

Municipal Area: Sorell

(26-17-87)

LAND ACQUISITION ACT 1993 NOTICE OF ACQUISITION (Section 18)

In pursuance of Section 18 of the *Land Acquisition Act 1993*, I, Timothy William Grant, Valuer-General acting as delegate of the Minister of the Crown for the time being administering the *Land Acquisition Act 1993* do hereby declare that the easement in the Schedule(s) hereto is taken and vested in the Crown absolutely under the said Act for the authorised purpose of an Easement of Support.

Given under my hand this 5th day of August 2020.

Tim Grant Valuer-General Department of Primary Industries, Parks, Water and Environment 134 Macquarie Street, Hobart

SCHEDULE ONE

An Easement of Support and restrictions as to the use of the land marked 'Easement of Support' on the Plan of Survey P157277 in the land situated in the Parish of Sorell Land District of Pembroke in the Office of the Recorder of Titles being the Easement Land consisting of 76.5m2 comprised in Folio of the Register Volume 157277 Folio 7 of which James Philip Alexander Cooper and Rebecca Jane Fuller are the registered proprietors.

SCHEDULE TWO

The Easement of Support is defined as follows: -

Firstly, all the full and free right and liberty for the Crown, its employees, agents and contractors at all times:

- a. to have access to and enter upon the Easement Land making good all damage occasioned thereby, for the purpose of installing Rock Bolts;
- b. to install, inspect, alter, repair, renew, and maintain the Rock Bolts on the Easement Land;
- c. to cut away, remove and keep clear all trees which may at any time encroach or be in or on the Easement Land and which may endanger or interfere with the proper installation and operation of the Rock Bolts and make good any damage occasioned thereby;
- d. to remove and keep clear all fencing and other obstructions or erections of any nature whatsoever which may at any time encroach or be in or on the Easement Land and which may endanger or interfere with the proper operation of the Rock Bolts and make good any damage occasioned thereby;
- e. to have the right to have the Rock Bolts remain on the Easement Land at all times.

Secondly the benefit of a covenant for the Crown not to excavate or penetrate the ground howsoever to a depth exceeding 1.2 metres to the intent that the burden of the covenant may run with and bind the Easement Land and every part thereof and that the benefit may be annexed to the easement first hereinbefore described.

Rock bolt means a steel rod drilled at or near a horizontal angle to the ground below the natural surface behind a retaining wall to provide structural support for the retaining wall.

Location: South East Traffic Solution-Midway Point Intersection Solution

Municipal Area: Sorell

(26-17-88)

(Section 18)

In pursuance of Section 18 of the *Land Acquisition Act 1993*, I, Timothy William Grant, Valuer-General acting as delegate of the Minister of the Crown for the time being administering the *Land Acquisition Act 1993* do hereby declare that the easement in the Schedule(s) hereto is taken and vested in the Crown absolutely under the said Act for the authorised purpose of an Easement of Support.

Given under my hand this 5th day of August 2020.

Tim Grant Valuer-General Department of Primary Industries, Parks, Water and Environment 134 Macquarie Street, Hobart

SCHEDULE ONE

An Easement of Support and restrictions as to the use of the land marked 'Easement of Support' on the Plan of Survey P157277 in the land situated in the Parish of Sorell Land district of Pembroke in the Office of the Recorder of Titles being the Easement Land consisting of 84.3m2 comprised in Folio of the Register Volume 157277 Folio 6 of which Hayden John Thors is the registered proprietor.

SCHEDULE TWO

The Easement of Support is defined as follows: -

Firstly, all the full and free right and liberty for the Crown, its employees, agents and contractors at all times:

- to have access to and enter upon the Easement Land making good all damage occasioned thereby, for the purpose of installing Rock Bolts;
- b. to install, inspect, alter, repair, renew, and maintain the Rock Bolts on the Easement Land:
- c. to cut away, remove and keep clear all trees which may at any time encroach or be in or on the Easement Land and which may endanger or interfere with the proper installation and operation of the Rock Bolts and make good any damage occasioned thereby;
- d. to remove and keep clear all fencing and other obstructions or erections of any nature whatsoever which may at any time encroach or be in or on the Easement Land and which may endanger or interfere with the proper operation of the Rock Bolts and make good any damage occasioned thereby;
- e. to have the right to have the Rock Bolts remain on the Easement Land at all times.

Secondly the benefit of a covenant for the Crown not to excavate or penetrate the ground howsoever to a depth exceeding 1.2 metres to the intent that the burden of the covenant may run with and bind the Easement Land and every part thereof and that the benefit may be annexed to the easement first hereinbefore described.

Rock bolt means a steel rod drilled at or near a horizontal angle to the ground below the natural surface behind a retaining wall to provide structural support for the retaining wall.

Location: South East Traffic Solution-Midway Point Intersection Solution

Municipal Area: Sorell

LAND ACQUISITION ACT 1993 NOTICE OF ACQUISITION

(Section 18)

In pursuance of Section 18 of the *Land Acquisition Act 1993*, I, Timothy William Grant, Valuer-General acting as delegate of the Minister of the Crown for the time being administering the *Land Acquisition Act 1993* do hereby declare that the easement in the Schedule(s) hereto is taken and vested in the Crown absolutely under the said Act for the authorised purpose of an Easement of Support.

Given under my hand this 5th day of August 2020.

Tim Grant Valuer-General Department of Primary Industries, Parks, Water and Environment 134 Macquarie Street, Hobart

SCHEDULE ONE

An Easement of Support and restrictions as to the use of the land marked 'Easement of Support' on the Plan of Survey P157277 in the land situated in the Parish of Sorell Land District of Pembroke in the Office of the Recorder of Titles being the Easement Land consisting of 70.6m2 comprised in Folio of the Register Volume 157277 Folio 5 of which Supercomp No 40 Pty Ltd is the registered proprietor.

SCHEDULE TWO

The Easement of Support is defined as follows: -

Firstly, all the full and free right and liberty for the Crown, its employees, agents and contractors at all times:

- to have access to and enter upon the Easement Land making good all damage occasioned thereby, for the purpose of installing Rock Bolts;
- b. to install, inspect, alter, repair, renew, and maintain the Rock Bolts on the Easement Land;
- c. to cut away, remove and keep clear all trees which may at any time encroach or be in or on the Easement Land and which may endanger or interfere with the proper installation and operation of the Rock Bolts and make good any damage occasioned thereby;
- d. to remove and keep clear all fencing and other obstructions or erections of any nature whatsoever which may at any time encroach or be in or on the Easement Land and which may endanger or interfere with the proper operation of the Rock Bolts and make good any damage occasioned thereby:
- e. to have the right to have the Rock Bolts remain on the Easement Land at all times.

Secondly the benefit of a covenant for the Crown not to excavate or penetrate the ground howsoever to a depth exceeding 1.2 metres to the intent that the burden of the covenant may run with and bind the Easement Land and every part thereof and that the benefit may be annexed to the easement first hereinbefore described.

Rock bolt means a steel rod drilled at or near a horizontal angle to the ground below the natural surface behind a retaining wall to provide structural support for the retaining wall.

Location: South East Traffic Solution-Midway Point Intersection Solution

Municipal Area: Sorell

(26-17-90)

(Section 18)

In pursuance of Section 18 of the *Land Acquisition Act 1993*, I, Timothy William Grant, Valuer-General acting as delegate of the Minister of the Crown for the time being administering the *Land Acquisition Act 1993* do hereby declare that the easement in the Schedule(s) hereto is taken and vested in the Crown absolutely under the said Act for the authorised purpose of an Easement of Support.

Given under my hand this 5th day of August 2020.

Tim Grant Valuer-General Department of Primary Industries, Parks, Water and Environment 134 Macquarie Street, Hobart

SCHEDULE ONE

An Easement of Support and restrictions as to the use of the land marked 'Easement of Support' on the Plan of Survey P59706 in the land situated in the Parish of Sorell Land District of Pembroke in the Office of the Recorder of Titles being the Easement Land consisting of 81.9m2 comprised in Folio of the Register Volume 59706 Folio 10 of which Dale Roger Hibberd and Joanne Jean Pickrell are the registered proprietors.

SCHEDULE TWO

The Easement of Support is defined as follows: -

Firstly, all the full and free right and liberty for the Crown, its employees, agents and contractors at all times:

- to have access to and enter upon the Easement Land making good all damage occasioned thereby, for the purpose of installing Rock Bolts;
- b. to install, inspect, alter, repair, renew, and maintain the Rock Bolts on the Easement Land:
- c. to cut away, remove and keep clear all trees which may at any time encroach or be in or on the Easement Land and which may endanger or interfere with the proper installation and operation of the Rock Bolts and make good any damage occasioned thereby;
- d. to remove and keep clear all fencing and other obstructions or erections of any nature whatsoever which may at any time encroach or be in or on the Easement Land and which may endanger or interfere with the proper operation of the Rock Bolts and make good any damage occasioned thereby;
- to have the right to have the Rock Bolts remain on the Easement Land at all times.

Secondly the benefit of a covenant for the Crown not to excavate or penetrate the ground howsoever to a depth exceeding 1.2 metres to the intent that the burden of the covenant may run with and bind the Easement Land and every part thereof and that the benefit may be annexed to the easement first hereinbefore described.

Rock bolt means a steel rod drilled at or near a horizontal angle to the ground below the natural surface behind a retaining wall to provide structural support for the retaining wall.

Location: South East Traffic Solution-Midway Point Intersection Solution

Municipal Area: Sorell

LAND ACQUISITION ACT 1993 NOTICE OF ACQUISITION

(Section 18)

In pursuance of Section 18 of the Land Acquisition Act 1993, I, Timothy William Grant, Valuer-General acting as delegate of the Minister of the Crown for the time being administering the Land Acquisition Act 1993 do hereby declare that the easement in the Schedule(s) hereto is taken and vested in the Crown absolutely under the said Act for the authorised purpose of an Easement of Support.

Given under my hand this 5th day of August 2020.

Tim Grant Valuer-General Department of Primary Industries, Parks, Water and Environment 134 Macquarie Street, Hobart

SCHEDULE ONE

An Easement of Support and restrictions as to the use of the land marked 'Easement of Support' on the Plan of Survey P138680 in the land situated in the Parish of Sorell Land District of Pembroke in the Office of the Recorder of Titles being the Easement Land consisting of 90.0m2 comprised in Folio of the Register Volume 138680 Folio 11 of which Jane Kenane is the registered proprietor.

SCHEDULE TWO

The Easement of Support is defined as follows: -

Firstly, all the full and free right and liberty for the Crown, its employees, agents and contractors at all times:

- a. to have access to and enter upon the Easement Land making good all damage occasioned thereby, for the purpose of installing Rock Bolts;
- b. to install, inspect, alter, repair, renew, and maintain the Rock Bolts on the Easement Land;
- c. to cut away, remove and keep clear all trees which may at any time encroach or be in or on the Easement Land and which may endanger or interfere with the proper installation and operation of the Rock Bolts and make good any damage occasioned thereby;
- d. to remove and keep clear all fencing and other obstructions or erections of any nature whatsoever which may at any time encroach or be in or on the Easement Land and which may endanger or interfere with the proper operation of the Rock Bolts and make good any damage occasioned thereby;
- to have the right to have the Rock Bolts remain on the Easement Land at all times.

Secondly the benefit of a covenant for the Crown not to excavate or penetrate the ground howsoever to a depth exceeding 1.2 metres to the intent that the burden of the covenant may run with and bind the Easement Land and every part thereof and that the benefit may be annexed to the easement first hereinbefore described.

Rock bolt means a steel rod drilled at or near a horizontal angle to the ground below the natural surface behind a retaining wall to provide structural support for the retaining wall.

Location: South East Traffic Solution-Midway Point Intersection Solution

Municipal Area: Sorell

(26-17-93)

(Section 18)

In pursuance of Section 18 of the *Land Acquisition Act 1993*, I, Timothy William Grant, Valuer-General acting as delegate of the Minister of the Crown for the time being administering the *Land Acquisition Act 1993* do hereby declare that the easement in the Schedule(s) hereto is taken and vested in the Crown absolutely under the said Act for the authorised purpose of an Easement of Support.

Given under my hand this 5th day of August 2020.

Tim Grant Valuer-General Department of Primary Industries, Parks, Water and Environment 134 Macquarie Street, Hobart

SCHEDULE ONE

An Easement of Support and restrictions as to the use of the land marked 'Easement of Support' on the Plan of Survey P59706 in the land situated in the Parish of Sorell Land District of Pembroke in the Office of the Recorder of Titles being the Easement Land consisting of 84.6m2 comprised in Folio of the Register Volume 59706 Folio 12 of which Peter John Ahokas is the registered proprietor.

SCHEDULE TWO

The Easement of Support is defined as follows: -

Firstly, all the full and free right and liberty for the Crown, its employees, agents and contractors at all times:

- to have access to and enter upon the Easement Land making good all damage occasioned thereby, for the purpose of installing Rock Bolts;
- b. to install, inspect, alter, repair, renew, and maintain the Rock Bolts on the Easement Land:
- c. to cut away, remove and keep clear all trees which may at any time encroach or be in or on the Easement Land and which may endanger or interfere with the proper installation and operation of the Rock Bolts and make good any damage occasioned thereby;
- d. to remove and keep clear all fencing and other obstructions or erections of any nature whatsoever which may at any time encroach or be in or on the Easement Land and which may endanger or interfere with the proper operation of the Rock Bolts and make good any damage occasioned thereby;
- e. to have the right to have the Rock Bolts remain on the Easement Land at all times.

Secondly the benefit of a covenant for the Crown not to excavate or penetrate the ground howsoever to a depth exceeding 1.2 metres to the intent that the burden of the covenant may run with and bind the Easement Land and every part thereof and that the benefit may be annexed to the easement first hereinbefore described.

Rock bolt means a steel rod drilled at or near a horizontal angle to the ground below the natural surface behind a retaining wall to provide structural support for the retaining wall.

Location: South East Traffic Solution-Midway Point Intersection Solution

Municipal Area: Sorell

LAND ACQUISITION ACT 1993 NOTICE OF ACQUISITION

(Section 18)

In pursuance of Section 18 of the *Land Acquisition Act 1993*, I, Timothy William Grant, Valuer-General acting as delegate of the Minister of the Crown for the time being administering the *Land Acquisition Act 1993* do hereby declare that the easement in the Schedule(s) hereto is taken and vested in the Crown absolutely under the said Act for the authorised purpose of an Easement of Support.

Given under my hand this 5th day of August 2020.

Tim Grant Valuer-General Department of Primary Industries, Parks, Water and Environment 134 Macquarie Street, Hobart

SCHEDULE ONE

An Easement of Support and restrictions as to the use of the land marked 'Easement of Support' on the Plan of Survey SP159 in the land situated in the Parish of Sorell Land District of Pembroke in the Office of the Recorder of Titles being the Easement Land consisting of 60.3m2 comprised in Folio of the Register Volume 59706 Folio 13 of which Christopher Joseph Eberle is the registered proprietor.

SCHEDULE TWO

The Easement of Support is defined as follows: -

Firstly, all the full and free right and liberty for the Crown, its employees, agents and contractors at all times:

- to have access to and enter upon the Easement Land making good all damage occasioned thereby, for the purpose of installing Rock Bolts;
- b. to install, inspect, alter, repair, renew, and maintain the Rock Bolts on the Easement Land:
- c. to cut away, remove and keep clear all trees which may at any time encroach or be in or on the Easement Land and which may endanger or interfere with the proper installation and operation of the Rock Bolts and make good any damage occasioned thereby;
- d. to remove and keep clear all fencing and other obstructions or erections of any nature whatsoever which may at any time encroach or be in or on the Easement Land and which may endanger or interfere with the proper operation of the Rock Bolts and make good any damage occasioned thereby:
- e. to have the right to have the Rock Bolts remain on the Easement Land at all times.

Secondly the benefit of a covenant for the Crown not to excavate or penetrate the ground howsoever to a depth exceeding 1.2 metres to the intent that the burden of the covenant may run with and bind the Easement Land and every part thereof and that the benefit may be annexed to the easement first hereinbefore described.

Rock bolt means a steel rod drilled at or near a horizontal angle to the ground below the natural surface behind a retaining wall to provide structural support for the retaining wall.

Location: South East Traffic Solution-Midway Point Intersection Solution

Municipal Area: Sorell

(26-17-94) (26-17-95)

(Section 18)

In pursuance of Section 18 of the *Land Acquisition Act 1993*, I, Timothy William Grant, Valuer-General acting as delegate of the Minister of the Crown for the time being administering the *Land Acquisition Act 1993* do hereby declare that the easement in the Schedule(s) hereto is taken and vested in the Crown absolutely under the said Act for the authorised purpose of an Easement of Support.

Given under my hand this 5th day of August 2020.

Tim Grant Valuer-General Department of Primary Industries, Parks, Water and Environment 134 Macquarie Street, Hobart

SCHEDULE ONE

An Easement of Support and restrictions as to the use of the land marked 'Easement of Support' on the Plan of Survey SP159 in the land situated in the Parish of Sorell Land District of Pembroke in the Office of the Recorder of Titles being the Easement Land consisting of 73.9m2 comprised in Folio of the Register Volume 59706 Folio 14 of which Laurence Richard Moody and Suzanne Mary Moody are the registered proprietors.

SCHEDULE TWO

The Easement of Support is defined as follows: -

Firstly, all the full and free right and liberty for the Crown, its employees, agents and contractors at all times:

- to have access to and enter upon the Easement Land making good all damage occasioned thereby, for the purpose of installing Rock Bolts;
- b. to install, inspect, alter, repair, renew, and maintain the Rock Bolts on the Easement Land:
- c. to cut away, remove and keep clear all trees which may at any time encroach or be in or on the Easement Land and which may endanger or interfere with the proper installation and operation of the Rock Bolts and make good any damage occasioned thereby;
- d. to remove and keep clear all fencing and other obstructions or erections of any nature whatsoever which may at any time encroach or be in or on the Easement Land and which may endanger or interfere with the proper operation of the Rock Bolts and make good any damage occasioned thereby;
- e. to have the right to have the Rock Bolts remain on the Easement Land at all times.

Secondly the benefit of a covenant for the Crown not to excavate or penetrate the ground howsoever to a depth exceeding 1.2 metres to the intent that the burden of the covenant may run with and bind the Easement Land and every part thereof and that the benefit may be annexed to the easement first hereinbefore described.

Rock bolt means a steel rod drilled at or near a horizontal angle to the ground below the natural surface behind a retaining wall to provide structural support for the retaining wall.

Location: South East Traffic Solution-Midway Point Intersection Solution

Municipal Area: Sorell

LAND ACQUISITION ACT 1993 NOTICE OF ACQUISITION

(Section 18)

In pursuance of Section 18 of the Land Acquisition Act 1993, I, Timothy William Grant, Valuer-General acting as delegate of the Minister of the Crown for the time being administering the Land Acquisition Act 1993 do hereby declare that the easement in the Schedule(s) hereto is taken and vested in the Crown absolutely under the said Act for the authorised purpose of an Easement of Support.

Given under my hand this 5th day of August 2020.

Tim Grant Valuer-General Department of Primary Industries, Parks, Water and Environment 134 Macquarie Street, Hobart

SCHEDULE ONE

An Easement of Support and restrictions as to the use of the land marked 'Easement of Support' on the Plan of Survey SP159 in the land situated in the Parish of Sorell Land District of Pembroke in the Office of the Recorder of Titles being the Easement Land consisting of 78.2m2 comprised in Folio of the Register Volume 59706 Folio 15 of which Julie Bannister and Michael Geoffrey Bannister are the registered proprietors.

SCHEDULE TWO

The Easement of Support is defined as follows: -

Firstly, all the full and free right and liberty for the Crown, its employees, agents and contractors at all times:

- a. to have access to and enter upon the Easement Land making good all damage occasioned thereby, for the purpose of installing Rock Bolts;
- b. to install, inspect, alter, repair, renew, and maintain the Rock Bolts on the Easement Land:
- c. to cut away, remove and keep clear all trees which may at any time encroach or be in or on the Easement Land and which may endanger or interfere with the proper installation and operation of the Rock Bolts and make good any damage occasioned thereby;
- d. to remove and keep clear all fencing and other obstructions or erections of any nature whatsoever which may at any time encroach or be in or on the Easement Land and which may endanger or interfere with the proper operation of the Rock Bolts and make good any damage occasioned thereby;
- e. to have the right to have the Rock Bolts remain on the Easement Land at all times.

Secondly the benefit of a covenant for the Crown not to excavate or penetrate the ground howsoever to a depth exceeding 1.2 metres to the intent that the burden of the covenant may run with and bind the Easement Land and every part thereof and that the benefit may be annexed to the easement first hereinbefore described.

Rock bolt means a steel rod drilled at or near a horizontal angle to the ground below the natural surface behind a retaining wall to provide structural support for the retaining wall.

Location: South East Traffic Solution-Midway Point Intersection Solution

Municipal Area: Sorell

(26-17-96) (26-17-97)

(Section 18)

In pursuance of Section 18 of the *Land Acquisition Act 1993*, I, Timothy William Grant, Valuer-General acting as delegate of the Minister of the Crown for the time being administering the *Land Acquisition Act 1993* do hereby declare that the easement in the Schedule(s) hereto is taken and vested in the Crown absolutely under the said Act for the authorised purpose of an Easement of Support.

Given under my hand this 5th day of August 2020.

Tim Grant Valuer-General Department of Primary Industries, Parks, Water and Environment 134 Macquarie Street, Hobart

SCHEDULE ONE

An Easement of Support and restrictions as to the use of the land marked 'Easement of Support' on the Plan of Survey SP159 in the land situated in the Parish of Sorell Land District of Pembroke in the Office of the Recorder of Titles being the Easement Land consisting of 89.5m2 comprised in Folio of the Register Volume 59706 Folio 16 of which Susan Theresa Becker is the registered proprietor.

SCHEDULE TWO

The Easement of Support is defined as follows: -

Firstly, all the full and free right and liberty for the Crown, its employees, agents and contractors at all times:

- to have access to and enter upon the Easement Land making good all damage occasioned thereby, for the purpose of installing Rock Bolts;
- b. to install, inspect, alter, repair, renew, and maintain the Rock Bolts on the Easement Land:
- c. to cut away, remove and keep clear all trees which may at any time encroach or be in or on the Easement Land and which may endanger or interfere with the proper installation and operation of the Rock Bolts and make good any damage occasioned thereby;
- d. to remove and keep clear all fencing and other obstructions or erections of any nature whatsoever which may at any time encroach or be in or on the Easement Land and which may endanger or interfere with the proper operation of the Rock Bolts and make good any damage occasioned thereby;
- e. to have the right to have the Rock Bolts remain on the Easement Land at all times.

Secondly the benefit of a covenant for the Crown not to excavate or penetrate the ground howsoever to a depth exceeding 1.2 metres to the intent that the burden of the covenant may run with and bind the Easement Land and every part thereof and that the benefit may be annexed to the easement first hereinbefore described.

Rock bolt means a steel rod drilled at or near a horizontal angle to the ground below the natural surface behind a retaining wall to provide structural support for the retaining wall.

Location: South East Traffic Solution-Midway Point Intersection Solution

Municipal Area: Sorell

LAND ACQUISITION ACT 1993 NOTICE OF ACQUISITION

(Section 18)

In pursuance of Section 18 of the *Land Acquisition Act 1993*, I, Timothy William Grant, Valuer-General acting as delegate of the Minister of the Crown for the time being administering the *Land Acquisition Act 1993* do hereby declare that the easement in the Schedule(s) hereto is taken and vested in the Crown absolutely under the said Act for the authorised purpose of an Easement of Support.

Given under my hand this 5th day of August 2020.

Tim Grant Valuer-General Department of Primary Industries, Parks, Water and Environment 134 Macquarie Street, Hobart

SCHEDULE ONE

An Easement of Support and restrictions as to the use of the land marked 'Easement of Support' on the Plan of Survey SP159 in the land situated in the Parish of Sorell Land District of Pembroke in the Office of the Recorder of Titles being the Easement Land consisting of 147.4m2 comprised in Folio of the Register Volume 59706 Folio 17 of which Nikolaus Mitsakis and Maria Joan Mitsakis are the registered proprietors.

SCHEDULE TWO

The Easement of Support is defined as follows: -

Firstly, all the full and free right and liberty for the Crown, its employees, agents and contractors at all times:

- a. to have access to and enter upon the Easement Land making good all damage occasioned thereby, for the purpose of installing Rock Bolts;
- b. to install, inspect, alter, repair, renew, and maintain the Rock Bolts on the Easement Land;
- c. to cut away, remove and keep clear all trees which may at any time encroach or be in or on the Easement Land and which may endanger or interfere with the proper installation and operation of the Rock Bolts and make good any damage occasioned thereby;
- d. to remove and keep clear all fencing and other obstructions or erections of any nature whatsoever which may at any time encroach or be in or on the Easement Land and which may endanger or interfere with the proper operation of the Rock Bolts and make good any damage occasioned thereby;
- e. to have the right to have the Rock Bolts remain on the Easement Land at all times.

Secondly the benefit of a covenant for the Crown not to excavate or penetrate the ground howsoever to a depth exceeding 1.2 metres to the intent that the burden of the covenant may run with and bind the Easement Land and every part thereof and that the benefit may be annexed to the easement first hereinbefore described.

Rock bolt means a steel rod drilled at or near a horizontal angle to the ground below the natural surface behind a retaining wall to provide structural support for the retaining wall.

Location: South East Traffic Solution-Midway Point Intersection Solution

Municipal Area: Sorell

(26-17-98) (26-17-99)

(Section 18)

In pursuance of Section 18 of the *Land Acquisition Act 1993*, I, Timothy William Grant, Valuer-General acting as delegate of the Minister of the Crown for the time being administering the *Land Acquisition Act 1993* do hereby declare that the easement in the Schedule(s) hereto is taken and vested in the Crown absolutely under the said Act for the authorised purpose of an Easement of Support.

Given under my hand this 5th day of August 2020.

Tim Grant Valuer-General Department of Primary Industries, Parks, Water and Environment 134 Macquarie Street, Hobart

SCHEDULE ONE

An Easement of Support and restrictions as to the use of the land marked 'Easement of Support' on the Plan of Survey SP159 in the land situated in the Parish of Sorell Land District of Pembroke in the Office of the Recorder of Titles being the Easement Land consisting of 333.9m2 comprised in Folio of the Register Volume 59706 Folio 18 of which Samuel Alan Jeanneret and Simone Helena Francis are the registered proprietors.

SCHEDULE TWO

The Easement of Support is defined as follows: -

Firstly, all the full and free right and liberty for the Crown, its employees, agents and contractors at all times:

- to have access to and enter upon the Easement Land making good all damage occasioned thereby, for the purpose of installing Rock Bolts;
- b. to install, inspect, alter, repair, renew, and maintain the Rock Bolts on the Easement Land:
- c. to cut away, remove and keep clear all trees which may at any time encroach or be in or on the Easement Land and which may endanger or interfere with the proper installation and operation of the Rock Bolts and make good any damage occasioned thereby;
- d. to remove and keep clear all fencing and other obstructions or erections of any nature whatsoever which may at any time encroach or be in or on the Easement Land and which may endanger or interfere with the proper operation of the Rock Bolts and make good any damage occasioned thereby;
- e. to have the right to have the Rock Bolts remain on the Easement Land at all times.

Secondly the benefit of a covenant for the Crown not to excavate or penetrate the ground howsoever to a depth exceeding 1.2 metres to the intent that the burden of the covenant may run with and bind the Easement Land and every part thereof and that the benefit may be annexed to the easement first hereinbefore described.

Rock bolt means a steel rod drilled at or near a horizontal angle to the ground below the natural surface behind a retaining wall to provide structural support for the retaining wall.

Location: South East Traffic Solution-Midway Point Intersection Solution

Municipal Area: Sorell

LAND ACQUISITION ACT 1993 NOTICE OF ACQUISITION

(Section 18)

In pursuance of Section 18 of the *Land Acquisition Act 1993*, I, Timothy William Grant, Valuer-General acting as delegate of the Minister of the Crown for the time being administering the *Land Acquisition Act 1993* do hereby declare that the easement in the Schedule(s) hereto is taken and vested in the Crown absolutely under the said Act for the authorised purpose of an Easement of Support.

Given under my hand this 5th day of August 2020.

Tim Grant Valuer-General Department of Primary Industries, Parks, Water and Environment 134 Macquarie Street, Hobart

SCHEDULE ONE

An Easement of Support and restrictions as to the use of the land marked 'Easement of Support' on the Plan of Survey SP7262 in the land situated in the Town of Sorell in the Office of the Recorder of Titles being the Easement Land consisting of 127.0m2 comprised in Folio of the Register Volume 7262 Folio 9 of which Shane Desmond Burton and Peggy Siu Burton are the registered proprietors.

SCHEDULE TWO

The Easement of Support is defined as follows: -

Firstly, all the full and free right and liberty for the Crown, its employees, agents and contractors at all times:

- to have access to and enter upon the Easement Land making good all damage occasioned thereby, for the purpose of installing Rock Bolts;
- b. to install, inspect, alter, repair, renew, and maintain the Rock Bolts on the Easement Land;
- c. to cut away, remove and keep clear all trees which may at any time encroach or be in or on the Easement Land and which may endanger or interfere with the proper installation and operation of the Rock Bolts and make good any damage occasioned thereby;
- d. to remove and keep clear all fencing and other obstructions or erections of any nature whatsoever which may at any time encroach or be in or on the Easement Land and which may endanger or interfere with the proper operation of the Rock Bolts and make good any damage occasioned thereby:
- e. to have the right to have the Rock Bolts remain on the Easement Land at all times.

Secondly the benefit of a covenant for the Crown not to excavate or penetrate the ground howsoever to a depth exceeding 1.2 metres to the intent that the burden of the covenant may run with and bind the Easement Land and every part thereof and that the benefit may be annexed to the easement first hereinbefore described.

Rock bolt means a steel rod drilled at or near a horizontal angle to the ground below the natural surface behind a retaining wall to provide structural support for the retaining wall.

Location: South East Traffic Solution-Midway Point Intersection Solution

Municipal Area: Sorell

(26-18-00) (26-18-01)

(Section 18)

In pursuance of Section 18 of the *Land Acquisition Act 1993*, I, Timothy William Grant, Valuer-General acting as delegate of the Minister of the Crown for the time being administering the *Land Acquisition Act 1993* do hereby declare that the easement in the Schedule(s) hereto is taken and vested in the Crown absolutely under the said Act for the authorised purpose of an Easement of Support.

Given under my hand this 5th day of August 2020.

Tim Grant Valuer-General Department of Primary Industries, Parks, Water and Environment 134 Macquarie Street, Hobart

SCHEDULE ONE

An Easement of Support and restrictions as to the use of the land marked 'Easement of Support' on the Plan of Survey SP159 in the land situated in the Parish of Sorell Land District of Pembroke in the Office of the Recorder of Titles being the Easement Land consisting of 90.9m2 comprised in Folio of the Register Volume 59706 Folio 9 of which Joy Lorraine Thomas is the registered proprietor.

SCHEDULE TWO

The Easement of Support is defined as follows: -

Firstly, all the full and free right and liberty for the Crown, its employees, agents and contractors at all times:

- to have access to and enter upon the Easement Land making good all damage occasioned thereby, for the purpose of installing Rock Bolts;
- b. to install, inspect, alter, repair, renew, and maintain the Rock Bolts on the Easement Land:
- c. to cut away, remove and keep clear all trees which may at any time encroach or be in or on the Easement Land and which may endanger or interfere with the proper installation and operation of the Rock Bolts and make good any damage occasioned thereby;
- d. to remove and keep clear all fencing and other obstructions or erections of any nature whatsoever which may at any time encroach or be in or on the Easement Land and which may endanger or interfere with the proper operation of the Rock Bolts and make good any damage occasioned thereby;
- e. to have the right to have the Rock Bolts remain on the Easement Land at all times.

Secondly the benefit of a covenant for the Crown not to excavate or penetrate the ground howsoever to a depth exceeding 1.2 metres to the intent that the burden of the covenant may run with and bind the Easement Land and every part thereof and that the benefit may be annexed to the easement first hereinbefore described.

Rock bolt means a steel rod drilled at or near a horizontal angle to the ground below the natural surface behind a retaining wall to provide structural support for the retaining wall.

Location: South East Traffic Solution-Midway Point Intersection Solution

Municipal Area: Sorell

LAND ACQUISITION ACT 1993 NOTICE OF ACQUISITION

(Section 18)

In pursuance of Section 18 of the *Land Acquisition Act 1993*, I, Timothy William Grant, Valuer-General acting as delegate of the Minister of the Crown for the time being administering the *Land Acquisition Act 1993* do hereby declare that the easement in the Schedule(s) hereto is taken and vested in the Crown absolutely under the said Act for the authorised purpose of an Easement of Support.

Given under my hand this 5th day of August 2020.

Tim Grant Valuer-General Department of Primary Industries, Parks, Water and Environment 134 Macquarie Street, Hobart

SCHEDULE ONE

An Easement of Support and restrictions as to the use of the land marked 'Easement of Support' on the Plan of Survey P233496 in the land situated in the Parish of Sorell Land District of Pembroke in the Office of the Recorder of Titles being the Easement Land consisting of 103.7m2 comprised in Folio of the Register Volume 233496 Folio 67 of which Colin Victor Lisson and Barbara Ann Lisson are the registered proprietors.

SCHEDULE TWO

The Easement of Support is defined as follows: -

Firstly, all the full and free right and liberty for the Crown, its employees, agents and contractors at all times:

- to have access to and enter upon the Easement Land making good all damage occasioned thereby, for the purpose of installing Rock Bolts;
- b. to install, inspect, alter, repair, renew, and maintain the Rock Bolts on the Easement Land:
- c. to cut away, remove and keep clear all trees which may at any time encroach or be in or on the Easement Land and which may endanger or interfere with the proper installation and operation of the Rock Bolts and make good any damage occasioned thereby;
- d. to remove and keep clear all fencing and other obstructions or erections of any nature whatsoever which may at any time encroach or be in or on the Easement Land and which may endanger or interfere with the proper operation of the Rock Bolts and make good any damage occasioned thereby:
- e. to have the right to have the Rock Bolts remain on the Easement Land at all times.

Secondly the benefit of a covenant for the Crown not to excavate or penetrate the ground howsoever to a depth exceeding 1.2 metres to the intent that the burden of the covenant may run with and bind the Easement Land and every part thereof and that the benefit may be annexed to the easement first hereinbefore described.

Rock bolt means a steel rod drilled at or near a horizontal angle to the ground below the natural surface behind a retaining wall to provide structural support for the retaining wall.

Location: South East Traffic Solution-Midway Point Intersection Solution

Municipal Area: Sorell

(26-18-02) (26-18-09)

(Section 16)

Pursuant to section 16 of the Land Acquisition Act 1993 (LAA) and section 56G of the Water and Sewerage Industry Act 2008 the Tasmanian Water & Sewerage Corporation Pty Ltd (ACN 162 220 653) (TasWater) (being an acquiring authority in accordance with the LAA), does hereby declare that the Pipeline and Services Easement described in Schedule 1 hereto is taken and vested in TasWater absolutely under the LAA for the authorised purpose of the to provide access to the sewerage main together with any other rights, functions or obligations stated in the Pipeline and Services Easement as described in Schedule 1.

Dated this twelfth day of August 2020.

For and on behalf of Tasmanian Water & Sewerage Corporation Pty Ltd (ACN 162 220 653),

JESSICA ROWBOTTOM, Legal Practitioner

Schedule 1

A Pipeline and Services Easement within that area of land described and shown as "PIPELINE & SERVICES EASEMENT VARIABLE WIDTH" (**Easement Land**) on the Plan at Schedule 2 within the land comprised in Folio of the Register Volume 177896 Folio 1 situated in the Town of Latrobe and registered in the name of Latrobe Council.

The Pipeline and Services Easement is defined as follows:-

THE FULL RIGHT AND LIBERTY for the TasWater at all times to:

- enter and remain upon the Easement Land with or without employees, contractors, agents and all other persons duly authorised by it and with or without machinery, vehicles, plant and equipment;
- (2) investigate, take soil, rock and other samples, survey, open and break up and excavate the Easement Land for any purpose or activity that TasWater is authorised to do or undertake;
- (3) install, retain, operate, modify, relocate, maintain, inspect, cleanse and repair the Infrastructure;
- (4) remove and replace the Infrastructure;
- (5) run and pass sewage, water and electricity through and along the Infrastructure;
- (6) do all works reasonably required in connection with such activities or as may be authorised or required by any law:
 - (1) without doing unnecessary damage to the Easement Land; and
 - leaving the Easement Land in a clean and tidy condition;
 - (3) if the Easement Land is not directly accessible from a highway, then for the purpose of undertaking any of the preceding activities TasWater may with or without employees, contractors, agents and all other persons authorised by it, and with or without machinery, vehicles, plant and equipment enter the Lot from the highway at any then existing vehicle entry and cross the Lot to the Easement Land; and
 - (4) use the Easement Land as a right of carriageway for the purpose of undertaking any of the preceding purposes on other land, TasWater reinstating any damage that it causes in doing so to any boundary fence of the Lot.

PROVIDED ALWAYS THAT:

(1) The registered proprietors of the Lot in the folio of the Register ("the Owner") must not without the written consent of TasWater first had and obtained (which cannot be unreasonably refused) and only in compliance with any conditions which form the consent:

- (a) alter, excavate, plough, drill or otherwise penetrate the ground level of the Easement Land;
- (b) install, erect or plant any building, structure, fence, pit, well, footing, pipeline, paving, tree, shrub or other object on or in the Easement Land;
- (c) remove any thing that supports, protects or covers any Infrastructure on or in the Easement Land;
- (d) do anything which will or might damage or contribute to damage to any of the Infrastructure on or in the Easement Land;
- (e) in any way prevent or interfere with the proper exercise and benefit of the Easement Land by TasWater or its employees, contractors, agents and all other persons duly authorised by it; or
- (f) permit or allow any action which the Owner must not do or acquiesce in that action.
- (2) TasWater is not required to fence any part of the Easement Land
- (3) The Owner may erect a fence across the Easement Land at the boundaries of the Lot.
- (4) The Owner may erect a gate across any part of the Easement Land subject to these conditions:
 - (a) the Owner must provide TasWater with a key to any lock which would prevent the opening of the gate; and
 - (b) if the Owner does not provide TasWater with that key or the key provided does not fit the lock, TasWater may cut the lock from the gate.
- (5) If the Owner causes damage to any of the Infrastructure, the Owner is liable for the actual cost to TasWater of the repair of the Infrastructure damaged.
- (6) If the Owner fails to comply with any of the preceding conditions, without forfeiting any right of action, damages or otherwise against the Owner, TasWater may:
 - (a) reinstate the ground level of the Easement Land; or
 - (b) remove from the Easement Land any building, structure, pit, well, footing, pipeline, paving, tree, shrub or other object: or
 - (c) replace anything that supported, protected or covered the Infrastructure.

Interpretation:

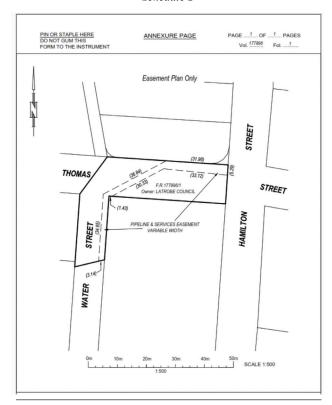
"Infrastructure" means infrastructure owned or for which TasWater is responsible and includes but is not limited to:

- (a) sewer pipes and water pipes and associated valves;
- (b) telemetry and monitoring devices;
- (c) inspection and access pits;
- (d) power poles and lines, electrical wires, electrical cables and other conducting media (excluding telemetry and monitoring devices);
- (e) markers or signs indicating the location of the Easement Land, the Infrastructure or any warnings or restrictions with respect to the Easement Land or the Infrastructure;
- (f) anything reasonably required to support, protect or cover any of the Infrastructure;
- (g) any other infrastructure whether of a similar nature or not to the preceding which is reasonably required for the piping of sewage or water, or the running of electricity, through the Easement Land or monitoring or managing that activity; and
- (h) where the context permits, any part of the Infrastructure.

Easement Land means the land depicted on the Plan by the notation as "PIPELINE & SERVICES EASEMENT VARIABLE WIDTH"

"Lot" means the land contained in Folio of the Register Volume 177896 Folio 1.

Schedule 2



LAND ACQUISITION ACT 1993 NOTICE OF ACQUISITION

(Section 16)

Pursuant to section 16 of the *Land Acquisition Act 1993* (LAA) and section 56G of the *Water and Sewerage Industry Act 2008* the Tasmanian Water & Sewerage Corporation Pty Ltd (ACN 162 220 653) (TasWater) (being an acquiring authority in accordance with the LAA), does hereby declare that the Land described in Schedule 1 and the Right of Way Easement described in Schedule 2 hereto is taken and vested in TasWater absolutely under the LAA for the authorised purpose of providing access to the Water Treatment Plant together with any other rights, functions or obligations stated in the Right of Way Easement as described in Schedule 2.

Dated this twelfth day of August 2020.

For and on behalf of Tasmanian Water & Sewerage Corporation Pty Ltd (ACN 162 220 653),

JESSICA ROWBOTTOM, Legal Practitioner

Schedule 1

That parcel of land marked on the Plan of Survey shown as Lot 2 as depicted on the Plan of Survey at Schedule 3 situated in the land comprised in Folio of the Register Volume 112916 Folio 2 in the Parish of Kittawa, Land District of King Island and registered in the name of Lynn Maree Cooper.

Schedule 2

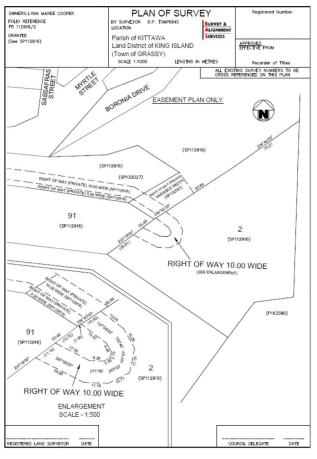
A Right of Way Easement within that area of land described and shown as "RIGHT OF WAY 10.00 WIDE" (**Easement Land**) on the Plan of Survey at Schedule 3 within the land comprised in Folio of the Register Volume 112916 Folio 2 in the Parish of Kittawa, Land District of King Island and registered in the name of Lynn Maree Cooper.

The Right of Way Easement is defined as follows:-

THE FULL RIGHT AND LIBERTY for TasWater to go, pass and repass over the Easement Land at all times for all purposes, with every person authorised by it and with machinery, vehicles, plant and equipment.

Easement Land means that portion of Land shown as "RIGHT OF WAY 10.00 WIDE" on the Plan of Survey at Schedule 3.

Schedule 3



Living Marine Resources

LIVING MARINE RESOURCES MANAGEMENT ACT 1995 FISHERIES (ROCK LOBSTER) RULES 2011

Notice - Dates of Opening and Closing of the Commercial Rock Lobster Fishery

I, Dr Ian Dutton, Director (Marine Resources) in the Department of Primary Industries, Parks, Water and Environment, acting pursuant to a delegation from the Minister for Primary Industries and Water made on 12 November 2018 and acting pursuant to section 20(1) of the *Living Marine Resources Management Act 1995* (the Act), hereby determine under rule 11 of the *Fisheries (Rock Lobster) Rules 2011*, (the Rules):

- a) the dates of the open seasons for the **commercial** rock lobster fishery for **male** rock lobster are as follows:
 - open season from 00:01 15 November 2020 for all State waters excluding the East Coast stock rebuilding zone; and
 - open season from 00:01 8 December 2020 for the East Coast stock rebuilding zone;
- b) the dates of the closed seasons for the commercial rock lobster fishery for male rock lobster are as follows:
 - closed season from 00:01 1 September 2021 for the "September closed region"; and
 - closed season from 00:01 1 October 2021 for all State waters;
- c) the dates of the open and closed seasons for the **commercial** rock lobster fishery for **female** rock lobster are as follows:
 - open season from 00:01 15 November 2020 for all State waters excluding the East Coast stock rebuilding zone;
 - open season from 00:01 8 December 2020 for the East Coast stock rebuilding zone; and
 - closed season from 00:01 1 May 2021 for all State waters;

where:

East Coast stock rebuilding zone means-

- a) all state waters lying eastwards of -
 - (i) (in the north) an imaginary line running due east from the high water mark of Eddystone Point along the line of latitude 40° 59' 35" south to the outer limit of State waters; and
 - (ii) (in the south) an imaginary line running due east from the southernmost extremity of Tasman Head, Bruny Island along the line of latitude 43° 30' 58" south to the outer limit of State waters; and
- b) Including waters of the **D'Entrecasteaux Channel**.

and where:

D'Entrecasteaux Channel is defined in the Fisheries (Rock Lobster) Rules 2011.

and where:

"September closed region" means State waters adjacent to the east, south and west coasts of Tasmania enclosed by an imaginary line starting at the high water mark on the east coast of the mainland of Tasmania at longitude 41° 16' 30" East (St Helens Point), then running due east to the limit of State waters, then running in a clockwise direction at the limit of State waters until that imaginary line meets the line of latitude 41° 29' 0 South off the west coast of Tasmania (3.7NM south of Sandy Cape), then running due east to the high water mark of the mainland of Tasmania and then running in an anticlockwise direction along the high water mark of Tasmania to the starting point of that imaginary line;

Unless otherwise defined in this notice, words and expressions used in this notice have the same meaning as in the *Living Marine Resources Management Act 1995* and the *Fisheries (Rock Lobster) Rules 2011*.

Dated: 4 August 2020

Dr Ian Dutton

Director Marine Resources

Information

For more information go to www.fishing.tas.gov.au or contact the Wild Fisheries Management Branch DPIPWE 1300 720 647 or (03) 6165 3036 or fishing.enquiries@dpipwe.tas.gov.au.

LIVING MARINE RESOURCES MANAGEMENT ACT 1995 FISHERIES (ROCK LOBSTER) RULES 2011

Notice - Dates of Opening and Closing of the Non-Commercial Rock Lobster Fishery

I, Dr Ian Dutton, Director (Marine Resources) in the Department of Primary Industries, Parks, Water and Environment, acting pursuant to a delegation from the Minister for Primary Industries and Water made on 12 November 2018 and acting pursuant to section 20(1) of the *Living Marine Resources Management Act 1995* (the Act), hereby determine under rule 11 of the *Fisheries (Rock Lobster) Rules 2011*, (the Rules):

- 1. the dates of the open and closed seasons for the **non-commercial** rock lobster fishery for **male** rock lobster are as follows:
 - · open season from 00:01 1 November 2020 for all State waters excluding the East Coast stock rebuilding zone; and
 - open season from 00:01 5 December 2020 for the East Coast stock rebuilding zone; and
 - closed season from 00:01 1 May 2021 for the Eastern Region; and
 - closed season from 00:01 1 September 2020 for all State waters
- 2. the dates of the open and closed seasons for the non-commercial rock lobster fishery for female rock lobster are as follows:
 - open season from 00:01 1 November 2020 for all State waters excluding the East Coast stock rebuilding zone;
 - open season from 00:01 5 December 2020 for the East Coast stock rebuilding zone; and
 - closed season from 00:01 1 May 2020 for all State waters.

where:

East Coast stock rebuilding zone means-

- a) all state waters lying eastwards of -
 - (i) (in the north) an imaginary line running due east from the high water mark of Eddystone Point along the line of latitude 40° 59' 35" south to the outer limit of State waters; and
 - (ii) (in the south) an imaginary line running due east from the southernmost extremity of Tasman Head, Bruny Island along the line of latitude 43° 30' 58" south to the outer limit of State waters; and
- b) Including waters of the D'Entrecasteaux Channel.

and where:

D'Entrecasteaux Channel and Eastern Region are defined in the Fisheries (Rock Lobster) Rules 2011.

Unless otherwise defined in this notice, words and expressions used in this notice have the same meaning as in the *Living Marine Resources Management Act 1995* and the *Fisheries (Rock Lobster) Rules 2011*.

Dated: 4 August 2020

Dr Ian Dutton

Director Marine Resources

Information

The non-commercial fishery includes fishing activities undertaken by holders of a recreational fishing licence and Aboriginal persons engaged in Aboriginal activities.

For more information go to www.fishing.tas.gov.au or contact the Wild Fisheries Management Branch DPIPWE 1300 720 647 or (03) 6165 3047or fishing.enquiries@dpipwe.tas.gov.au.

Poisons

POISONS ACT 1971

INSTRUMENT OF APPOINTMENT

I, Sam Halliday, being and as the Chief Pharmacist and a delegate of the Minister for Health, pursuant to section 23 of the *Poisons Act 1971* (the Act) hereby appoint each of the persons named below as an inspector for the purposes of the Act:

- Constable Benjamin Austin
- · Constable Rohan Johnson
- · Senior Constable Natalie Siggins
- Detective Senior Constable Angus Dobner
- Constable Matt Lilley
- · Constable Hayden Ransley
- I/C Constable Phillip Money
- Constable Hayley How
- Senior Constable Joshua Partridge
- · Wayne Hardman
- · Steven Plakalovic
- · Charmaine Blue
- · Xanthe Clifford

Each of the appointments will commence on the date that notice of the appointments is published in the Tasmanian Government Gazette and will remain in force until revoked.

Dated this tenth day of August 2020.

SAM HALLIDAY Chief Pharmacist

Emergency Management

EMERGENCY MANAGEMENT ACT 2006

Appointment of Deputy Municipal Emergency Management Coordinator

Notice is hereby given that in accordance with Section 23 of the *Emergency Management Act 2006*, the following appointment has been made for a period of five (5) years commencing on the date of this Notice.

Mr Jason Branch, Deputy Municipal Emergency Management Coordinator, Central Highlands Council.

Dated this fourth day of August 2020.

THE HON. MARK SHELTON MP Minister for Police, Fire and Emergency Management

EMERGENCY MANAGEMENT ACT 2006

Appointment of Municipal Emergency Management Coordinator

Notice is hereby given that in accordance with Section 23 of the *Emergency Management Act 2006*, the following appointment has been made for a period of five (5) years commencing on the date of this Notice.

Mr Graham Rogers, Municipal Emergency Management Coordinator, Central Highlands Council.

Dated this fourth day of August 2020.

THE HON. MARK SHELTON MP Minister for Police, Fire and Emergency Management

Staff Movements

Permanent Appointments

Agency	Duties Assigned	Employee	Probation Period	Date of Effect
Department of Health	Psychologist	N Kansal	6 Months	04/08/2020
Department of Health	Registered Nurse	G Pilkington	6 Months	02/08/2020
Department of Health	Registered Nurse	K Pederson	6 Months	02/08/2020
Justice	Court Clerk	J Young	6 Months	01/09/2020
Education	Teacher	H Waugh	12 Months	04/08/2020
Department of Health	Ward Clerk	B Patterson	6 Months	10/08/2020
Education	Network Support Officer	W Marshall	6 Months	06/08/2020
Education	Adminstrative Officer - Blended Learning	K Richardson	6 Months	10/08/2020
Education	Administrative Officer - Blended Learning	J Salter	6 Months	10/08/2020
Department of Health	Administrative Assistant	L Singline	6 Months	06/08/2020
Department of Health	Hospital Aide	K Fransden	6 Months	06/08/2020
State Growth	Principal Policy Officer	S Suitor	Nil	10/08/2020
Justice	Records Officer	E Lowe	Nil	10/08/2020
Department of Health	Psychologist - Paediatrics	H Hutchinson	6 Months	10/08/2020
Department of Health	Senior Contract Officer	J Stagg	6 Months	07/09/2020
Education	Education Facility Attendant	J Walton	6 Months	17/08/2020

Appointment of Officers

Agency	Duties Assigned	Employee	Term	Date of Effect
State Growth	Director, Major Energy Projects	S Sharples	5 Years	24/07/2020

Fixed-Term Appointments of greater than 12 Months

Agency	Duties Assigned	Employee	Term	Date of Effect	
Justice	Court Support Officer	K O'Brien	36 Months	03/08/2020	
Tasmanian Audit Office	Graduate Financial Auditor	C Norton	48 Months	24/08/2020	

Promotion of Permanent Employees

Agency	Duties Assigned	Employee	Date of Effect
State Growth	ICT Support Officer	G Keogh	27/07/2020

Resignation of Permanent Employees

Agency	Duties Assigned	Employee	Date of Effect
Primary Industries, Parks, Water and Environment	Ranger	G Cole	05/08/2020
Department of Health	Senior Social Worker	A Taggart	31/07/2020
Department of Health	Registered Nurse	C Kinch	24/07/2020
Department of Health	Registered Nurse	J Wilson	01/08/2020
Department of Health	AHP Manager	B Ellem	31/07/2020
Department of Health	partment of Health Home Help		28/07/2020
Education	Teacher Assistant	K Mendonca	22/07/2020
Education	Teacher	B Rose	20/07/2020
Justice	Senior Planning Officer	C Mitchell	03/08/2020
Department of Health	Administrative Assistant	A Shaw	31/07/2020

Primary Industries, Parks, Water and Environment	Regional Water Management Officer	S Morgan	03/08/2020
Department of Health	Pharmacist	H Leiblich	06/08/2020
Department of Health	Administrative Assistant	O Watson	04/08/2020
Department of Health	epartment of Health Registered Nurse		07/08/2020
ustice Executive Assistant		D Chapman-Clark	07/08/2020
Department of Health	Senior Social Worker	S Warrilow-Williams	07/08/2020
Department of Health	Ward Cleaner	K Pearce	07/08/2020

Retirement of Permanent Employees

Agency	Duties Assigned	Employee	Date of Effect
Department of Health	Principal Consultant	P Geeves	08/08/2020
Department of Health	Driver	R Bird	31/07/2020
Department of Health	Clinical Nurse Consultant - Lactation Consultant	J Hanson	31/07/2020
Education	Teacher	S Maher	21/07/2020
Department of Health	Clinical Nurse Specialist - CATT	A Elliott	31/07/2020
Department of Health	Care Assistant	J Escobar	31/07/2020
Department of Health	Clinical Nurse Consultant - Refugee Health Services	F Burslem	07/08/2020
Primary Industries, Parks, Water and Environment	Ranger	A Edwards	17/07/2020

Transfer of Permanent Employees

Agency	Duties Assigned	Employee	Transferred Agency	Date of Effect
Primary Industries, Parks,	Work Health and Safety	A Portanger	TasTAFE	06/08/2020
Water and Environment	Manager	Aronanger	1051ATE	00/08/2020



Do you need to work from home or remotely? Do you need access to all your documents?

Acrodata can collect and provide digitise-on-demand from 2 to 20,000 archive boxes. You will have same-day or next-day digital conversion of your files.

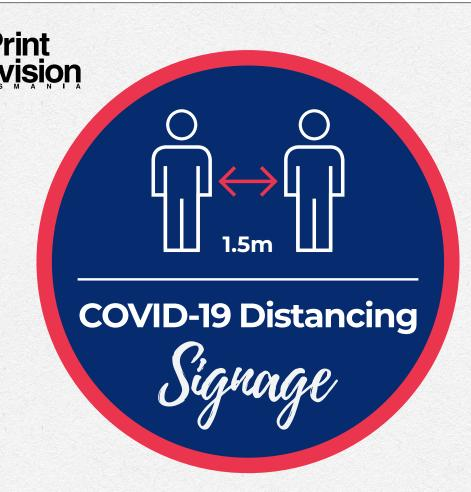
Contact us to arrange collection today



(1300 227 632



info@acrodata.com.au



Tasmanians have sacrificed a lot to control COVID-19.

Business needs to continue to support social distancing standards for their staff and customers.

Your COVID-19 distancing signage needs to be clear and visible, and conform to government guidelines.

The Print Division can customise your COVID-19 compliant signage and print.

Competitive pricing and fast turnaround.

We are here to help all Tasmanians get back to business



We care about **Human Rights**



We care about Our Neighbours



We care about **Our Planet**





Document **Management** TASMANIA

TASY PTY LTD ABN 93 156 490 185 T/A



(P) Hobart, Moonah, Launceston











Disclaimer.

Products and services advertised in this publication are not endorsed by the State of and the State does not accept any responsibility for the content or quality of reproduction. The Contractor reserves the right to reject any advertising material it considers unsuitable for government publication. Copyright.

The Tasmanian Government Gazette and Tasmanian State Services are subject to the Copyright Act. No part of any material published in the Tasmanian Government Gazette or the Tasmanian State Services Notices may be reproduced except in accordance with the Copyright Act.

Printed by Acrodata Tasmania Pty Ltd under authority of the Government of the State of Tasmania.